1

GENERAL CERTIFICATE OF EDUCATION (GCE) BOARD

MAP WORK

General Certificate of Education Examination

Geography 2-store constitutes 35.3% of the marks in the paper and 21.5% of the marks for the whole 2.50 of 0000 Weater advised to spend about One Hour on this question.

JUNE 2021	ORDINARY LEVEL
Subject Title	Geography
Paper No.	Paper 2
Subject Code No.	on and 0550 and a local 08 and the analysis and a state in state many of 0.0
elet e	gcerevísíon.com and activitation and activitation and activitation and activitation and activitation activita
(2 ma (2 ma (2 ma	to the second a Half (2 ¹ / ₂) hours a second with second of the second
(Em: 0=1+1+1)	es 30 marks. All the other Questions carry 20 marks each. memory this
	sub-divided has the sub marks in brackets.
a questions involving	g calculations, all steps of the working MUST be shown.
an outline MAP and	d/or GRAPH are used, they must be tied inside your answer booklet,
Dpposite the written	part of the answer. ST FOUR QUESTIONS ANSWERED WILL BE MARKED
tear k)	Coast land, river valley and hot descri-
u are reminded of the	necessity for good English and orderly presentation in your answers.
	1.1 Control 12, pressure and which bells of the grade using a Well annohised dragsam.
frances (and a sub-	at Some 1900 booran causes of global scoreing on Whet THIER ways can be used to man to state calles interess affected // that P. Whet THIER ways can be used to man to state calles interess affected //
	0
e 2021/0550/2/B	Tu

Man Ister (M) of O.)

R Calles Mail Stel anal

for more past questrions, corrections and notes, download the app "kawlo" on playstore or visit http://www.gcerevision.com gcerevision.com

for more past questrions, corrections and notes, download the gpp "kawlo" on playstore or visit http://www.gcerevision.com

SECTION A MAP WORK

This question constitutes 33.3% of the marks in the paper and 21.5% of the marks for the whole subject. You are advised to spend about One Hour on this question.

1.	Study the Ordnance Survey Map Extract of Waddington, (1; 50000) and answer the following qu	estions:
	(a) (i) Describe the nature of the landscape in grid square 9658.(ii)state:	(2 marks)
	- Four human features found in grid reference 9856.	-2= 6 marks)
	(b) On a graph paper, draw a cross section along northing 60 from 940600 to 020600 and annotate	-2-0 marks)
	(i) A 15 trunk road,	
	(ii) railway cutting,(iii) river Brant ,	
	(iv) electricity transmission line.	
	Give the section an appropriate title and vertical scale of 1 cm: 20m	(8 marks)
	(c) (i) State the direction of the church in Coleby (975607) from the church in Harmston (975624)	(2 marks)
	(ii) Calculate the distance along the electricity transmission lines from (962598) to 991597)	(
		(2 marks)
	(d) (i) Compare the settlement of Waddington and Leadenham under the headings: size, shape ar (2+2)	d functions. 2+2=6 marks)
	(ii) Comment on the distribution of woodland in the map.	(4 marks)
		,
	oT) or is estrict or add of estimate at all on the sime of the standard is the standard is	otal 30 marks)

SECTION B PHYSICAL GEOGRAPHY

2. (a) Distinguish between weather and climate.

(b) (i) Name ONE erosional and ONE depositional feature from each of the following areas:	(3 marks)
Coast land, river valley and hot desert.	(4 marks)
(ii) Draw ONE erosional and ONE depositional feature, from the features named.	(4 marks)
(c) Outline the pressure and wind belts of the globe using a well annotated diagram	(4 marks)
 (d) Name TWO human causes of global warming (e) What THREE ways can be used by man to stay safely in areas affected by earthquake haz 	(2 marks) ards?
and the second	(3 marks)
	(Total 20 marks)

June 2021/0550/2/B

Go to the next page

for more past questrions, corrections and notes, download the app "kawlo" on playstore or visit http://www.gcerevision.com

gcerevision.com

						3								
3.	(a) Differentiate between J	ohysica	al and	l chem	ical w	eather	ing.							(4 marks)
	(b) Study the table below t	that sh	ows t	emper	ature a	und rai	nfall:							
	Months	J	F	Μ	Α	Μ	J	J	Α	S	0	N	D	
	Temperature (°C)	28	29	30	29	28	29	26	24	27	26	29	29	
2)(Y 11 1 1	Rainfall (mm)	21	49	127	174	105	308	431	600	462	568	119	18	
	(i) Name the instrumen (ii) Using a graph pap	ts used er, plo	to ol t the t	btain tl temper	he info	ormatic and ra	on on f infall g	the tab graph (le. 9climo	graph) for th	ie wea	ther s	(2 marks) station. (5 marks)

(d) Name THREE stores and THREE outputs in the hydrological cycle.

(Total 20 marks)

(3 marks)

SECTION C

HUMAN GEOGRAPHY

(a) State four similarities between plantation farming and extensive mechanized farming. (4 marks)

(b) Describe THREE problems facing fish and forest resources in the world today. (3 + 3 = 6 marks)

(c) Account for the growth of many urban centres in the world since the 1950s. (4 marks)

(d) Explain, using THREE reasons, why many manufacturing industries are few in Developing Countries. (6 marks)

5. (a) Match the following problems in column ONE with the corresponding solution that is appropriate in column TWO.

	Problems		Solutions
i	Disused factory buildings	Α	Encouraging the informal sector
ii	Water supply shortage	В	Development of business parks
iii	Pollution of the air	C	Building of more new roads
iv	Unemployment	D	Building more new reservoirs
v	Traffic congestion	E	Improve security and discourage rural-urban migration
vi	Crime and Vandalism	F	Education and fines for more than allowed emission

(b) (i) Briefly describe TWO ways by which industrial growth brings about global warming.

(ii) Study the table and answer the questions that follow:

Age(Years)	Country A	Country B
0-15	58%	15%
16-64	38%	63%
65+	4%	22%

Which of these is an Advanced Industrialized Country (AIC)? Give TWO reasons.

(5 marks)

(6 marks)

(5 marks)

(c) Outline TWO problems and TWO solutions of road transport development in Least Industrialized Countries (LICs). (4 marks)

(Total 20 marks)

- Turn Over

June 2021/0550/2/B

4.

for more past questrions, corrections and notes, download the app "kawlo" on playstore or visit http://www.gcerevision.com

⁽Total 20 marks)

for more past questrions, corrections and notes, download the app "kawlo" on playstore or visit http://www.gcerevision.com

4 SECTION D

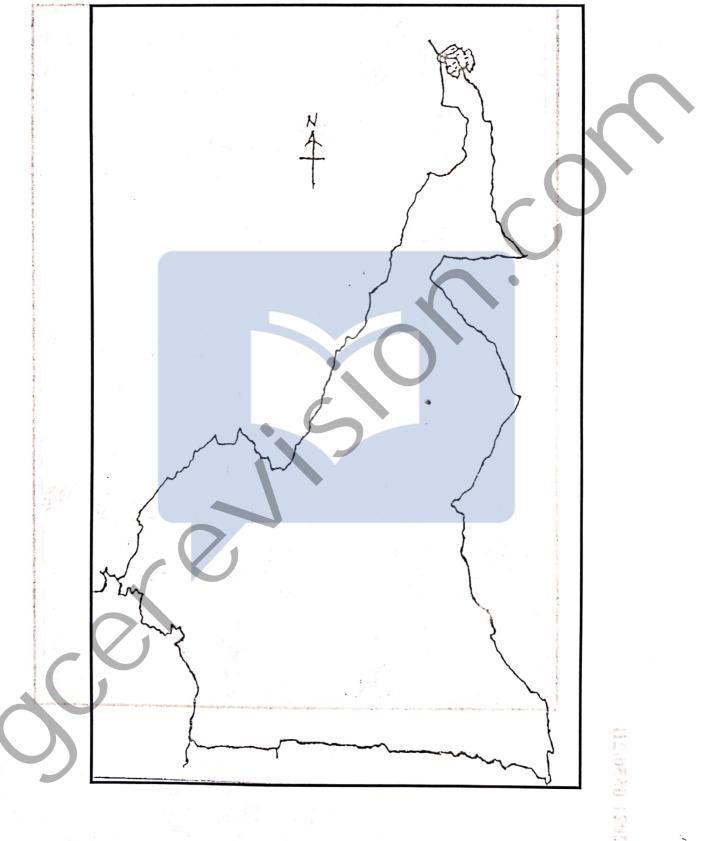
SECTION D	
CAMEROON GEOGRAPHY	 Differentiate between p
6. (a) Locate and name the following information on the outline map of Camer The Equatorial forest zone; river Chari; Cameroon mour the Congo basin; the Chad-Cameroon pipeline; one Indus	strial region (7 marks)
 (b) Describe the climatic characteristics of the equatorial region of Cameroo temperature. (c) (i) Describe TWO reasons why livestock rearing is highly carried out in the economy. 	in the northern parts of Cameroon. (4 marks)
(ii) One area of sparse population;	ative Finite Turat shot (* 1997) - 14 State († 1996) - 14
(iii) A forest reserve;	
(v) One area where mining of petroleum (oil) takes place.	att for an and god of (6marks)
(b) Give TWO reasons for the low population density in the region marked in a	
(c) (i) Describe TWO problems common to Cameroon towns today.	 all the state of t
(ii) State the attempts made by government to solve these problems.	(3 + 2 = 5 marks)
(d) "Cameroon will become an emergent state by the year 2035". How is t	he Government of Cameroon
preparing for this in the following sectors?	
(i) Manufacturing industries (ii) Energy (iii) Minerals	and is supported by a set of the
) entes by wheth industrial securit brings about global Gamman (15 marks)	
	(Total 20 marks)
Age() ear(s) Conatro 1 Compty II	
(stran i) instan OWF with 9 PT, (thus I book man book	
no. 1946a astanam efi und transport Jevelopment in Lenst Industrializad Commissi (4 maries)	
June 2021/0550/2/B	11 (1997) 12 (1997) - 10 (1997)

for more past questrions, corrections and notes, download the app "kawlo" on playstore or visit http://www.gcerevision.com

gcerevísíon.com

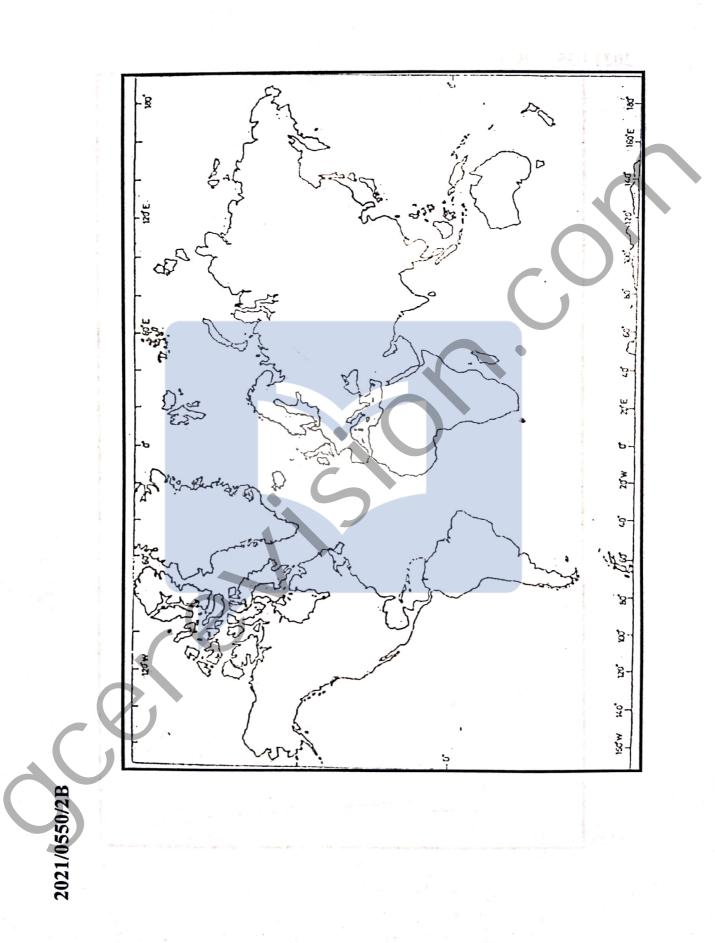
for more past questrions, corrections and notes, download the app "kawlo" on playstore or visit http://www.gcerevision.com

2021/0550/2B

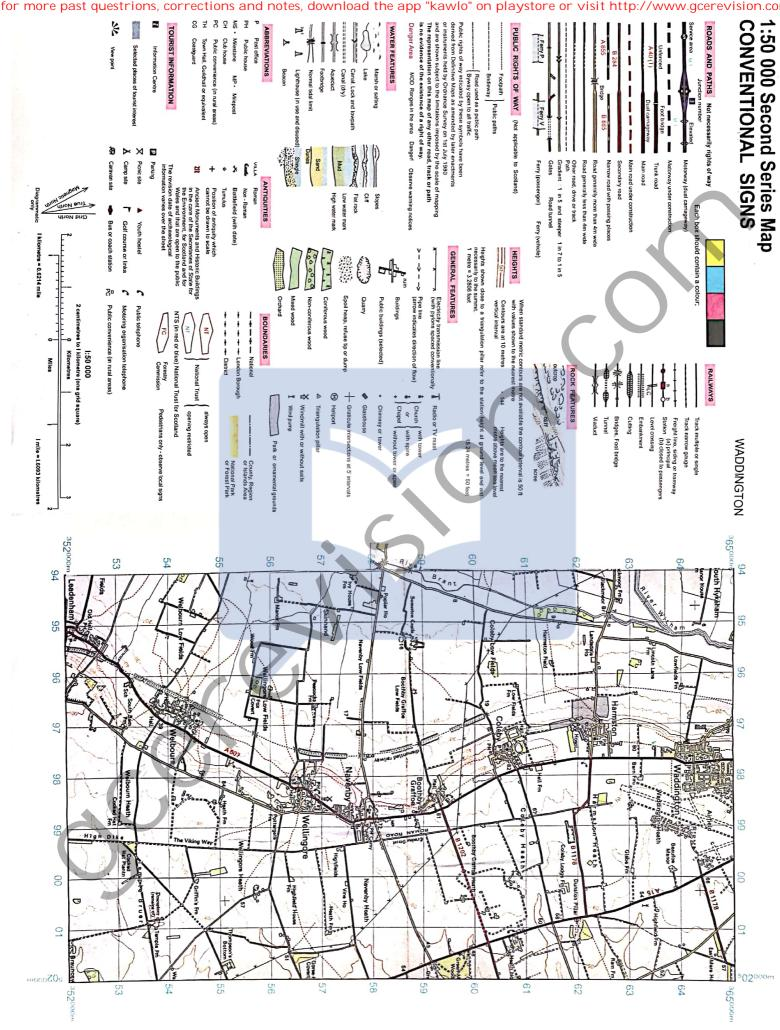


for more past questrions, corrections and notes, download the app "kawlo" on playstore or visit http://www.gcerevision.com

for more past questrions, corrections and notes, download the app "kawlo" on playstore or visit http://www.gcerevision.com



for more past questrions, corrections and notes, download the app "kawlo" on playstore or visit http://www.gcerevision.com



for more past questrions, corrections and notes, download the app "kawlo" on playstore or visit http://www.gcerevision.com gcerevision.com